KŌIWI TANGATA REPORT

Te Taiwhenua o Wairoa Kōiwi tangata provenanced to Wairoa

AUGUST 2019



Research conducted by Dr Amber Kiri Aranui Pou Rangahau Rautaki Kōiwi Karanga Aotearoa Repatriation Programme

Introduction

The Museum of New Zealand Te Papa Tongarewa (Te Papa) has been involved in the repatriation of kōiwi tangata and Toi moko since the early 1980s. The involvement in repatriation began through the work of the late Māui Pomare and was supported by the Department of Internal Affairs and the Ministry of Foreign Affairs.

In May 1999 a meeting held between representatives of Māori, Government agencies and Te Papa considered issues relating to repatriation. This meeting gave overwhelming support for Te Papa's continued involvement in this important work.

In May 2003 Te Papa established the Karanga Aotearoa Repatriation Programme. This formalised Te Papa's repatriation work, and in turn became recognised and mandated as the official repatriation programme supported by the New Zealand Government.

Te Papa's work, as mandated, is governed by these five overarching principles:

- The government's role is one of facilitation it does not claim ownership of koiwi tangata;
- Repatriation from overseas institutions and individuals is by mutual agreement only;
- No payment for kōiwi tangata will be made to overseas institutions;
- Kōiwi tangata must be identified as originating from New Zealand; and
- Māori are to be involved in the repatriation of koiwi tangata, including determining final resting places, where possible.

The Purpose of this report is to outline the history of the kōiwi tangata currently held in Te Papa's Wāhi Tapu with provenance to Wairoa, Hawke's Bay. It is hoped that this report, together with iwi/hapū discussions, will assist in returning these kōiwi tangata to their final resting place.

International Repatriations

Since 2004, Te Papa has carried out repatriations from approximately 50 institutions in countries including: Great Britain, United States of America, Netherlands, Argentina, Australia, Canada and Germany, Sweden, Norway and France. Te Papa currently holds 193 Toi moko and over 500 kōiwi tangata. However, a number of these were repatriated by the former National Museum prior to 1998, and many also came from the collection held by the Dominion Museum.

Domestic Repatriations

After the kōiwi tangata are returned from overseas, they undergo a period of investigation and research to collect information pertaining to their provenance.

Where provenance is achieved, discussions and negotiations are undertaken to repatriate the kōiwi tangata back to their place of origin or initial point of collection.

A general definition of provenance is the 'point of collection' or 'origin'. The primary purpose of determining the provenance of kōiwi tangata, therefore, is to confirm the original collection point (for example, the burial site). Information regarding the collector of the kōiwi tangata is also researched, where possible, to assist in confirming provenance. The Karanga Aotearoa Repatriation Programme uses a wide range of primary and secondary sources to research the provenance for kōiwi tangata.

Kōiwi tangata are sometimes removed from their place of origin by collectors, or other mechanisms including natural disturbances (such as earthquakes or flooding), trade, and theft. There are also other contexts in which kōiwi tangata can be removed from their resting places, such as archaeological excavations and commercial developments. Researching the provenance of kōiwi tangata completely is very important.

With most domestic repatriations, discussions occur with an iwi and its related hapü. However, in situations where more than one iwi have an interest in a location or rohe, Te Papa holds discussions with all relevant groups.

Page 3

Since the early beginnings of the repatriation work undertaken by the National Museum, approximately 100 kōiwi tangata have been successfully domestically repatriated to their region of origin and its related iwi, including Te Tairāwhiti, Ngāti Kurī, Whanganui, Rangitāne o Wairau, Muaūpoko, Ngāi Tahu, Ngāti Maniapoto, Ngāti Apa ki Rangitīkei, Tauranga Moana iwi, Ngāti Whakaue, and the iwi of Waikaremoana and Waiuku, Pōrangahau, Waimārama.

Kōiwi Tangata Information

Te Papa records ancestral remains with a kōiwi tangata (KT) number. This numbering system is not an accession record; kōiwi tangata and Toi moko are held and cared for by Te Papa but are not accessioned into the collection. Instead, kōiwi tangata (KT) numbers are used to assist in the collation of information regarding particular kōiwi and these numbers help us to identify and track their place in Te Papa. You may also note other numbers related to the kōiwi tangata, PAn (which are the museums old Ethnology Register Pacific Anthropology numbers), DM (which are the old Dominion Museum accession numbers), and old accession numbers (i.e. 1968/101). These numbers if present have been included to ensure that all information relating to the kōiwi tangata is provided.

The circumstances surrounding each köiwi tangata can be very different, however in this case all kõiwi tangata were collected from the same area by the same person/s. In instances where we do not have much available information, or avenues for further research, we have to rely on the accuracy of the details provided with the köiwi tangata when they arrive at Te Papa. However every effort is made to validate all information.

Provenance Information for KT140

This tūpuna was located on the river bed of the Wairoa River (Figure 1 and Figure 3). The record suggests that the remains had washed out of an old urupā that has not been used for approximately 70 years (Figure 2). The tūpuna was collected and presented by W. A. Simpson of Queens Street Wairoa. This address is in close proximity to the river and may indicate the wider area in which the remains were found.



Figure 1: Map of Wairoa showing the possible provenance area for KT140

Description of Skeletal Remains

This tūpuna consists of one lower jaw (mandible) only, with 16 teeth and 3rd molars impacted, which are all in good condition with little wear.

W. a linfrion 26. Que n. N.B. Recented & Vian M.B. Wantoa. Specimen formed in nucleon bed at Wantoa. Thought to be of Chaorie. Wanhood out of Maon burial ground which has not be Maon burial ground which has not be

Figure 2: Note associated with KT140 with description of location

140 Maori Mandible. PANTSO. Jairoa, Hawkes Bay. Found in a River bed at Wairoa. rshed out of Naori. burial ground in which has not been sed for Moyrs. (no ace. date given - but note addressed to Roliver.) Teeth in good condition, hardly worn, Brd melars e impacted. Ro. 1 LS. 87654321 12345678 pres. W.A. Simpson 46 QueenST, Wainon H.B.

Figure 3: PAn 140 (KT140) Record Card

Archaeological Information

As can be seen in Figure 4 there is a large number of archaeological sites in and around the vicinity of the Wairoa River. These sites range from papa kāinga, pā, and terraces to ovens and midden sites.

The area in the vicinity of Queen Street where the donor of the kōiwi tangata lived at the time shows several recorded pā (Figure 5) and it is therefore possible that the tupuna is connected to one of the following:

- X19/17: Settlement
- X19/22: Riwhara or Ahipaniki Pā
- X19/39: Kaimango Pā, Spooners Point
- X19/164: Pä
- X19/170: Pä
- X19/206: Takitimu or Waihirere papa kāinga
- X19/285: Te Uhi papa kāinga

The mention in the note of the unused urupa has not been recorded by NZAA; however local knowledge may be able to identify the location of this site.

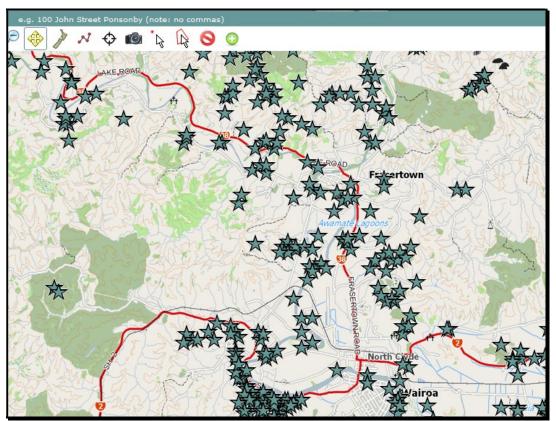


Figure 4: map showing the extent of recorded archaeological sites in and around Wairoa

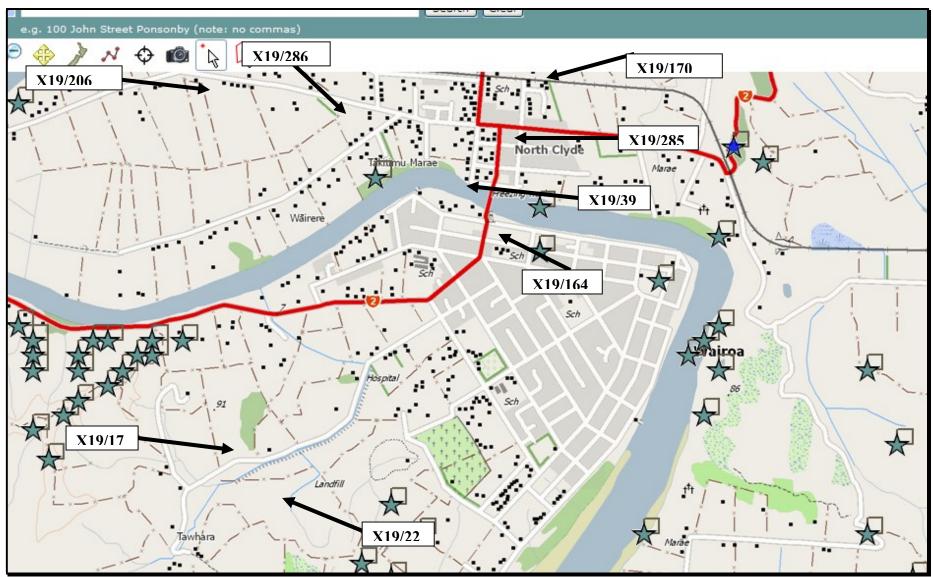


Figure 5: Map of recorded archaeological sites in Wairoa, with pā identified

Conclusion

A mandible was discovered in a river bed at Wairoa by a Mr W A Simpson, who believed it had washed out of an Urupa which had no been used for many years. This urupā has not been identified however a number of pā and papa kāinga have been identified in the Wairoa area, through the New Zealand Archaeological Association site record scheme. Local knowledge however would be valuable in identifying a more precise location.

Domestic Repatriation

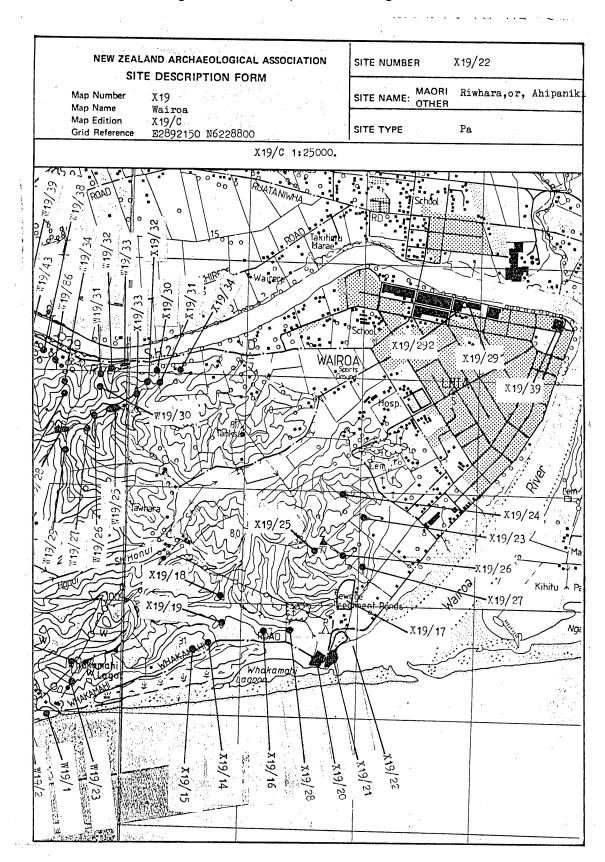
On Tuesday 20 August 2019, a ceremony was held in Wellington on Te Papa's Marae Rongomaraeroa where the tūpuna, KT140 was formally handed back to the Iwi for domestic repatriation. On behalf of Ngāti Kahungunu o Wairoa Taiwhenua, the chair of the Iwi Authority, *Mr Nigel How* received the tūpuna on behalf of the Iwi.

Te Herekiekie Herewini HEAD OF REPATRIATION Karanga Aotearoa Repatriation Programme Museum of New Zealand Te Papa Tongarewa

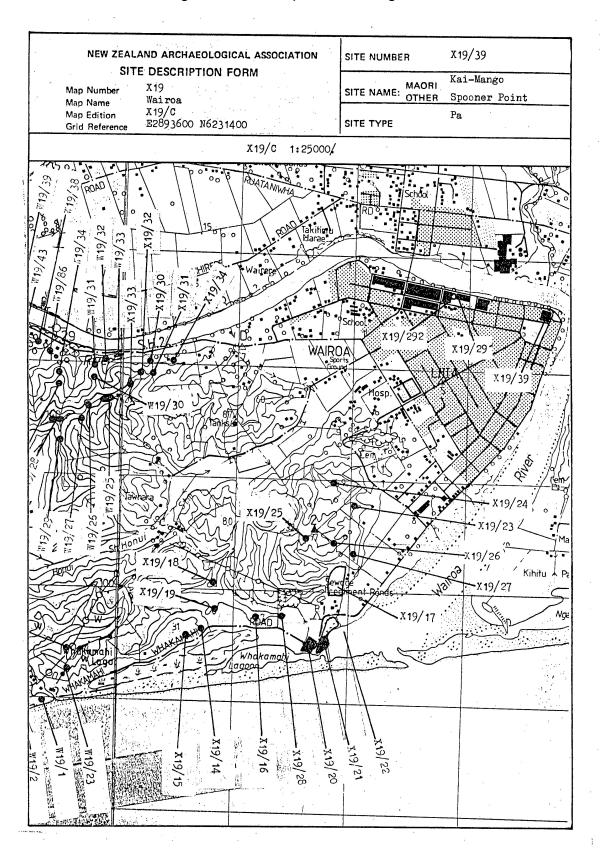
Appendix I: NZAA Site Record Forms

	FORM (NZMS260	DATE VISITED	• • •
			Settlement
NZMS 260 map number NZMS 260 map name	X19 Waiora	SITE NAME. MAORI	
NZMS 260 map edition	X19/C June 87 Final	OTHER -	1480
Grid References	to the second se	0 Northing 6 2 2	9 1 0 0
1. Aids to relocation of s	ite (attach a sketch map)		,
	Gently sloping land Wes	t of the farm house,	
	4 A	· .	· ·
2. State of site and possil	ple future damage		
	Pasture., see below.		
	subvarory boo boacht		а А
3. Description of site (Su	pply full details, history, local enviror	nment, references, sketches, etc. If e.	tra sheets are attached,
include a summary her	re)		
	m		
		a is part of a large area by the Brethertons, mos	
	40 years ago. Many maor	i artifacts, greenstone,	and lots
	of Victorian coins were Whereabouts of these no	found while tending pote	toes here.
a		tlemt may have moved to	his location.
	·		
		et i i i i i i i i i i i i i i i i i i i	
. · · · · · · · · · · · · · · · · · · ·			
4. Owner Mrs Br	etherton Te	enant/Manager	
	the second se		
Address 318 Ma	rine Parade Ac	ldress	
	rine Parade Ac		
Address 318 Ma Wairoa	rine Parade Ac	ldress	
Address 318 Ma Wairoa	rine Parade Ac	ldress	
Address 318 Ma Wairoa 5. Nature of information	rine Parade Ac	ldress	
Address 318 Ma Wairoa 5. Nature of information Photographs (reference	rine Parade Ac	ldress	
Address 318 Ma Wairoa 5. Nature of information Photographs (reference	rine Parade Ac (hearsay, brief or extended visit, etc. e numbers, and where they are held)	ldress	
Address 318 Ma Wairoa 5. Nature of information Photographs (reference Aerial photographs (re	rine Parade Ac (hearsay, brief or extended visit, etc. e numbers, and where they are held) ference numbers, and clarity of site)	j Info John Bretherton 	
Address 318 Ma Wairoa 5. Nature of information Photographs (reference Aerial photographs (re 6. Reported by D C	rine Parade Ac (hearsay, brief or extended visit, etc. e numbers, and where they are held) ference numbers, and clarity of site)	jdress j Info John Bretherton lekeeper	
Address 318 Ma Wairoa 5. Nature of information Photographs (reference Aerial photographs (re 6. Reported by D C Address 17 W	rine Parade Ac (hearsay, brief or extended visit, etc. e numbers, and where they are held) ference numbers, and clarity of site) Nevin Fil	jdress j Info John Bretherton lekeeper	
Address 318 Ma Wairoa 5. Nature of information Photographs (reference Aerial photographs (re 6. Reported by D C Address 17 W Whan	rine Parade Ac (hearsay, brief or extended visit, etc. e numbers, and where they are held) ofference numbers, and clarity of site) Nevin Fill Vakelin St Da	jdress j Info John Bretherton lekeeper	
Address 318 Ma Wairoa 5. Nature of information Photographs (reference Aerial photographs (re 6. Reported by D C Address 17 W	rine Parade Ac (hearsay, brief or extended visit, etc. e numbers, and where they are held) ofference numbers, and clarity of site) Nevin Fill Vakelin St Da	jdress j Info John Bretherton lekeeper	
Address 318 Ma Wairoa 5. Nature of information Photographs (reference Aerial photographs (re 6. Reported by D C Address 17 W Whan	rine Parade Ac (hearsay, brief or extended visit, etc. e numbers, and where they are held) ofference numbers, and clarity of site) Nevin Fill Vakelin St Da	jdress j Info John Bretherton lekeeper	
Address 318 Ma Wairoa 5. Nature of information Photographs (reference Aerial photographs (re 6. Reported by Address 17 W Whan 7. Key words 8. New Zealand Register	rine Parade Ac (hearsay, brief or extended visit, etc. e numbers, and where they are held) (ference numbers, and clarity of site) Nevin Fil Nakelin St Da agarei,	j Info John Bretherton. lekeeper nte	
Address 318 Ma Wairoa 5. Nature of information Photographs (reference Aerial photographs (re 6. Reported by D C Address 17 W Whan 7. Key words	rine Parade Ac (hearsay, brief or extended visit, etc. e numbers, and where they are held) (ference numbers, and clarity of site) Nevin Fil Nakelin St Da agarei,	j Info John Bretherton. lekeeper nte	
Address 318 Ma Wairoa 5. Nature of information Photographs (reference Aerial photographs (re 6. Reported by Address 17 W Whan 7. Key words 8. New Zealand Register	rine Parade Ac (hearsay, brief or extended visit, etc. e numbers, and where they are held) (ference numbers, and clarity of site) Nevin Fil Nakelin St Da agarei,	j Info John Bretherton. lekeeper nte	
Address 318 Ma Wairoa 5. Nature of information Photographs (reference Aerial photographs (re 6. Reported by D C Address 17 W Whan 7. Key words 8. New Zealand Register NZHPT Site Field Cod	rine Parade Ac (hearsay, brief or extended visit, etc. e numbers, and where they are held) ference numbers, and clarity of site) Nevin Fil Nevin Fil agarei, of Archaeological Sites (for office use e	j Info John Bretherton. lekeeper ite	
Address 318 Ma Wairoa 5. Nature of information Photographs (reference Aerial photographs (re 6. Reported by D C Address 17 W Whan 7. Key words 8. New Zealand Register NZHPT Site Field Cod Latitude S	rine Parade Ac (hearsay, brief or extended visit, etc. e numbers, and where they are held) (ference numbers, and clarity of site) Nevin Fil Nakelin St Da agarei,	idress / Info John Bretherton. lekeeper nte 	
Address 318 Ma Wairoa 5. Nature of information Photographs (reference Aerial photographs (re 6. Reported by D C Address 17 W Whan 7. Key words 8. New Zealand Register NZHPT Site Field Cod Latitude S	rine Parade Ac (hearsay, brief or extended visit, etc. e numbers, and where they are held) iference numbers, and clarity of site) Nevin Fil lakelin St Da ugarei, of Archaeological Sites (for office use e Longitude	j Info John Bretherton lekeeper tte e E Present condition and future dange	
Address 318 Ma Wairoa 5. Nature of information Photographs (reference Aerial photographs (re 6. Reported by D C Address 17 W Whan 7. Key words 8. New Zealand Register NZHPT Site Field Cod Latitude S	entire Parade Ac (hearsay, brief or extended visit, etc. e numbers, and where they are held) oference numbers, and clarity of site) Nevin Fill Nevin Fill Jarei, Da of Archaeological Sites (for office use e e Longitude ent today a	idress / Info John Bretherton. lekeeper nte 	

Metric map name Metric map editio	wairoa	Ine 87 Final	DATE VISITED ^{24.1} SITE TYPE SITE NAME: MAOR OTHEF	Pa Riwha ra
Grid Reference	Easting	2 8 9 2 1 5	0 Northing 6	2 2 8 8 0 0
1. Aids to relocat	tion of site <i>(attach a s</i> Where Ko	sketch map) opu Rd meets the :	river.	
		· .		
2. State of site ar	nd possible future dar	mage		
	Probably	y all washed away	, from Lambert's lo	cation.
3. Description of include a sumr		ails,history, local environ	ment, references, sketches,	etc. If extra sheets are attache
p321	; Pa Riwhara,c extending fro the sea beach The river bar at present.	om about the common a and to the foot	encement of the wes of the pilot reser extending much fart	ht bank of the river tern pile wall to ve(flangihoua pa). her out than it does
or in	vidence of sett n paddocks arou also Rangihoua	und here.	in sections , drair	s and riverside,
4. Owner Address			ant/Manager dress	· · · · ·
				· · · ·
Address	 rmation <i>(hearsay, bri</i>		dress	above
Address 5. Nature of info		Ade	dress	above
Address 5. Nature of infor Photographs <i>(r</i>	reference numbers, an	Adu ef or extended visit, etc.)	dress	above
Address 5. Nature of info Photographs <i>(r</i>	reference numbers, an	Add ef or extended visit, etc.) nd where they are held) bers, and clarity of site) . File	Visit, & as 4- 	above
Address 5. Nature of infor Photographs (r Aerial photogr 6. Reported by Address	reference numbers, an aphs (reference numb D C Nevin 17 Wakelin St	Add ef or extended visit, etc.) nd where they are held) bers, and clarity of site) t File t	Visit, & as 4- 	above

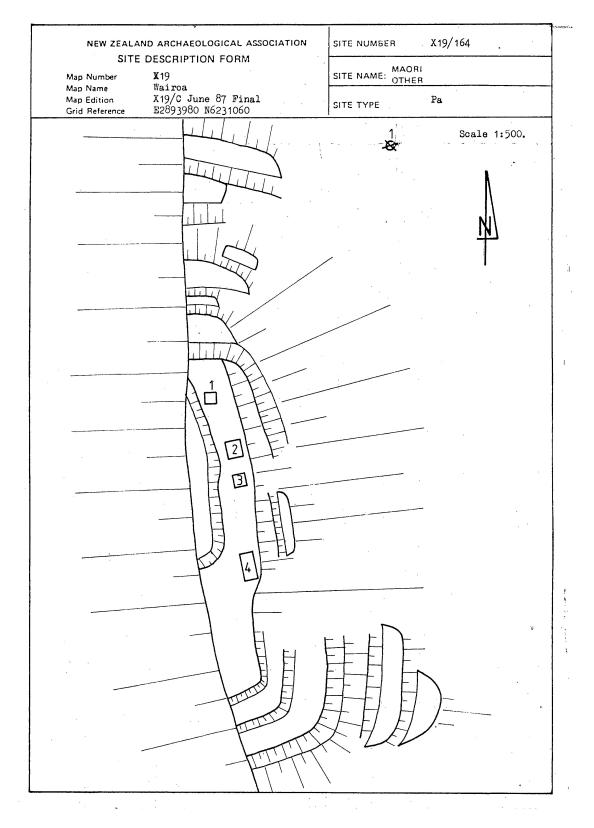


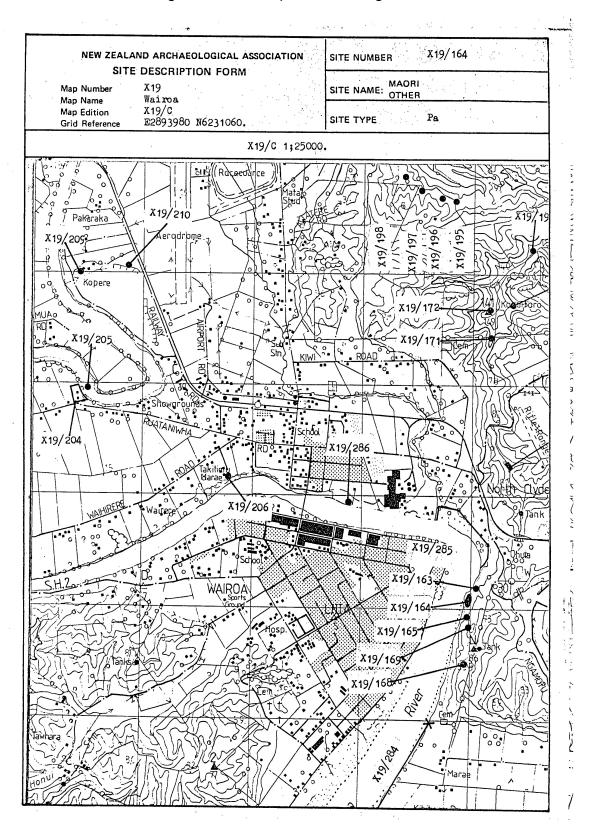
Netric map number Netric map name Netric map edition	D FORM (METRIC) X19 Wairoa X19/C June 87 Final	NZAA METRIC SITE NUMBER DATE VISITED SITE TYPE SITE NAME: MAORI OTHER	Pa Kai-mango Spooners Point
Grid Reference	Easting 2 8 9 3 6 0	0 Northing 6 2 3	1 4 0 0
1. Aids to relocation of	site (attach a sketch map)		
	Marine Parade, Tennis cou at Spooners Point.	irts and playing fields	
2. State of site and poss	sible future damage		
	as above.		
3. Description of site (S include a summary h	Supply full details, history , local environn	nent, references, sketches, etc. If extra	sheets are attached,
	at Spooners Point A	ly fortified pa, in a comm portion of the ditch and b visible, and not long ago ere uncovered.	ank facing
	Mitchell, J H, pp 121 and Kai-mango was a pa of Te	d 126. Rauhina, first wife of Ta	puwae.
	Lambert, T, p 346 Kai-mango was occupied in	n 1818–19	
· .			
4. Owner Address	Wairoa Disctrict Ten Council Add Wairoa	ant/Manager Iress	
Address	Council Add		
Address 5. Nature of informatio	Council Add Wairoa	iress	· · ·
Address 5. Nature of informatio Photographs <i>(referen</i>	Council Add Wairoa n (hearsay, brief or extended visit, etc.)	iress	· · · · · · · · · · · · · · · · · · ·
Address 5. Nature of informatio Photographs <i>(referen</i>	Council Add Wairoa In (hearsay, brief or extended visit, etc.) ce numbers, and where they are held) reference numbers, and clarity of site)	Visit, as above. keeper	
Address 5. Nature of informatio Photographs <i>(referen</i> Aerial photographs <i>(r</i> 6. Reported by Address	Council Add Wairoa In (hearsay, brief or extended visit, etc.) ce numbers, and where they are held) reference numbers, and clarity of site) D C Nevin File 17 Wakelin St	Visit, as above. keeper	



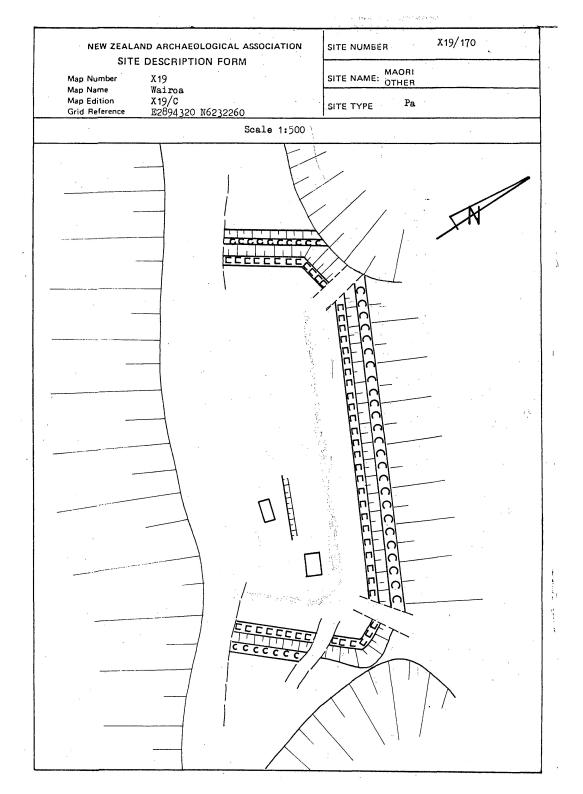
X19/39. was unable to find his way to the Heads to visit his relations, and had to traverse the bed of the river to get there. Native settle-ments extended from the Waiparuparu up to Spooner's Point and round nearly the full length of Marine Parade, as it is at present. Here not many years ago the posts of Manukanui pa were dug up near the wharf, and at Locke Street the contractor for the drainage works cut through an old-time hangi Maori, where mayhap many a captive was cooked to a turn. A large Native burying ground was situated at a spot in the old-time Clyde Hotel garden, near two large karaka trees, cut down some time ago to make room for extension of premises. There was another burying round in front of the neveent nort-office, where time ago to make room for exclusion or present post-office, where another burying ground in front of the present post-office, where also human remains were found not long ago—and mighty ad-jacent to the Maori ovens, too! On the bank of the river, from Grey Street to north of Rose Street, there stood Kairakau pa, a large palisaded enclosure containing hundreds of Natives, the chief being Maihi Kaimoana. There were also extensive culti-vations of wheat along the bank at the rear of the pas, also maize, potatoes, kumara and taro right up to Lockwood's Point, at the extreme west of our present town. Not long ago the writer was able to trace the furrows of the wheat-fields on sections over which the European holders of later years had permitted the swetch-brier, or tataramoa, to spread. At many lent leaves l growths of tion extended to the Rauwa town side of Turiroa. The conflagra-tion extended to the Rauwa (as the Wairoa town flat was then called) and it burned for nearly a month, almost everything in the shape of timber being destroyed except close to the Maori settlements. Prior to that, when the "kie-kie" (cabbage-palm) grew luxuriantly, it was fixed burned. the shape of timber being destroyed except close to the Maori settlements. Prior to that, when the "kie-kie" (cabbage-palm) grew luxuriantly, it was fired by an angry chief because some of his people disregarded the rahui and started to gather the succu-lent leaves before the appointed day. There were then dense growths of flax all over the town flat. Much of it comprised growths of flax all over the town flat. Much of it comprised magnificent blades ten or twelve feet long, and so dense was the growth that when Mr. Torr landed at Spooner's Point-then the centre of the Native settlements, and named Kannango-he the settlements, and named Kannango-he was unable to find his way to the Heads to visit his relations, and and 380 what she alleged to be her to be seen rau-rakau, near Putere, and in a fit of temper set fire to the bush chieftainess in her own right, became dissatisfied at not receiving years later, area of standing timber In retailation hat after the sale of the township site to the Government, points raspberries, matai The present town flat in 1862 was covered with a white pine grew in profusion several Paora Apatu's sister, Hipora, who claimed ged to be her proper share of the purchase-money she sold all the land from Turiroa up to Wharetogether with heavy scrub. J al large patches of burnt bush, STORY OF OLD WAIROA large patches of apples, was in the g the river-banks. ches s and cherries, p - hanks. The Tawhara valley. There were also 1, but the largest bulk of these besides It is stated to be a other Some But I must descend to more prosaic matters. At this stage in Te Wairoa's history pigs and goats roamed the pre-Farming sent town flat, and when the larder required replenish-the ing it was only necessary to go a little distance from Flat. the back door for a sucking pig, a full-grown grunter, Flat. the back door for a sucking pig, a full-grown grunter, the night to run zoo head of cattle, the "rent," or, as the Moris scientific expedition, and nu une Flawke's Bay a very successful nursery business, announ-Hawke's Bay a very successful nursery business, announce Hawke's Bay a ver on the products in great number an institution that has existed almost from time immemoriall These cattle were of enormous size, many of them scaling con-siderably over 1,000bs, each. Time was evidently no object in the growing of beet in those days, and even if it was not very tender-well, the teeth of the Maori people were very good in would put it, the "utu," being one bullock per year delivered to the chief for his sole use and benefit; so that "the long pac-dock," so warmly cherished still by some of the Europeans, is into the Tawhara valley, there were some lovely glades, where the New Zealand birds still sang, where the clematis and the other bush plants perfumed the air, and where the few young people then in Te Wairoa loved to roam, and where sweet oregrown with scrub to permit of winter traveling. The valu-able flat lands now owned by Messrs. Black Bros. were under water the greater part of the year, and properly designated "the swamp," though in summer time, along the base of the hills and were raised as early as 1840 by the late r. of the present-day Sturms and Mrs. Ben Glass---wh at Mahia. There he occupied himself in gardening, iberally orcharded in great numbers and preserved dant harvest drawn from the se generally secured for a second drove. and by foot tracks, for the beautitu nothings were uttered with but one to hear. out finally they disappeared. Te Wairoa. they spread all along what but the greater part of it was too wet and too of their cultivations, STORY OF OLD WAIROA He had come out to ion, and in the sev mention that Lewis—who evidently had an eve -sowed some purple sweet-pea near the Heads, the sea what is now known as Kopu Road, The town flat was simply traversed Ξ. rivers and lagoons, and fat), shellfish birds New The Maoris Glass-who . W. C. Sturm—father Glass—who then lived (which Zealand with l haunts were ris lived chiefly ch they snared and, in conmany an abunpoints nov 38

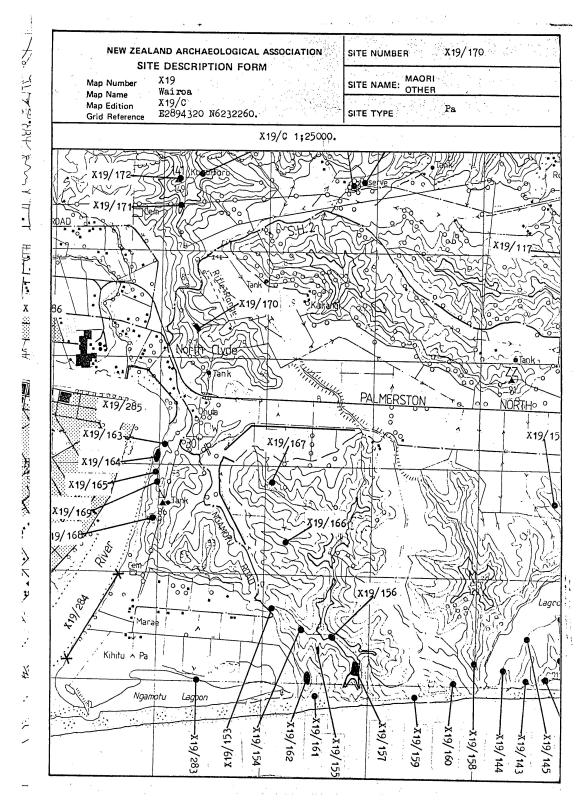
Metric map Metric map Metric map	name	X19 Wai r oa	ne 87 Fir		DATE VIS SITE TYP SITE NAM			Pa
Grid Refer	rence	Easting	2 8 9	398	0 Nor	thing <u>6</u> 2	3 1	0 6 0
1. Aids to	relocation of	site <i>(attach a</i> :	sketch map)		-	1. 1		
		Distinct	hill 200	Om SW of N	gamotu Rd	, on side o	f river	r.
÷					. `			
2. State of	site and poss	ible future da	mage					
		Pasture,	average,	, blackber	ry .			
3. Descrip	tion of site (S	upply full det	ails.history_l	local environm	ent reference	s, sketches, etc.	lf extra sh	heets are att
	a summary he					,		
	The pao	ccupies a	hill dir	rectly ove	rlooking	he Wairoa	river 1	8m below
	Early pho	tos of th	is area a	precipitou show a ste	s and a c. ep slope 1	liff down to but the cli	ne lowe ff anne	er part.
	this cent	uries ero	sion.					x
	There are	4 pits a	long the	highest r	idge, and is about	a 2m lower	terrac	e along
	The major	' scarps a	re 3-4m b	nigh and t	erraces do	own the nog	thern s	lope hav
	1-3m scar	ps. The e	astern sl	lope is ve	ry steep a	and unused	except	to the a
		terraces		a slight s	100.7*			
	20m South	of the e	dra on th)	loolchoo	
	into a 5	、of the e エ うm terr	dge os th ace.			3 x 3m x ?b	lackber	rry is du
	into a 5 Midden 1	x 5m terr is expose	ace. d in the	eroding s	, a pit, ide of a g	ullgrat th	e foot	of the a
	into a 5 Midden 1 and slump	x 5m terr is expose ed , 1.2m	ace. d in the long, at	eroding s least 50	, a pit, ide of a g cm thick w	ully at th under 18cm	e foot clean b	of the s lack to
	into a 5 Midden 1 and slump concentra a few g.r	x 5m terr is expose ed , 1.2m ted mostl .s. and f	ace. d in the long, at y whole s .c.g.r.s.	eroding s least 50 hells, 50	, a pit, ide of a g cm thick t % pipi 30-	ully at th under 18cm -50mm, 50%	e foot clean b cockle	of the solack top 20-30mm
	into a 5 Midden 1 and slump concentra a few g.r 20m South	x 5m terr is expose ed , 1.2m ted mostl .s. and f , a stock	ace. d in the long, at y whole s .c.g.r.s. eroded s	eroding s least 50 shells, 50	, a pit, ide of a g cm thick t % pipi 30 d 1m long	ully at th under 18cm	e foot clean b cockle	of the solack top 20-30mm
	into a 5 Midden 1 and slump concentra a few g.r 20m South pipi and	x 5m terr is expose ed , 1.2m ted mostl .s. and f , a stock	ace. d in the long, at y whole s .c.g.r.s. eroded s hroughout	eroding s least 50 hells, 50	, a pit, ide of a g cm thick t % pipi 30 d 1m long	gully at th inder 18cm -50mm, 50% 50cm highy	e foot clean b cockle	of the solack top 20-30mm
	into a 5 Midden 1 and slump concentra a few g.r 20m South pipi and Pit 1, 2	x 5m terr is expose ed , 1.2m ted mostl .s. and f ., a stock cockle, t	ace. d in the long, at y whole s .c.g.r.s. eroded s hroughout deep	eroding s least 50 shells, 50	, a pit, ide of a g cm thick u % pipi 30 d 1m long sed soil. 3, 2 x 20	gully at th inder 18cm -50mm, 50% 50cm highy	e foot clean b cockle has sh	of the solack top 20-30mm nell frag
	into a 5 Midden 1 and slump concentra a few g.r 20m South pipi and Pit 1, 2 2, 3	x 5m terr is expose ed, 1.2m ted mostl .s. and f , a stock cockle, t x 2m x 1m x 3m x 20	ace. d in the long, at y whole s .c.g.r.s. eroded s hroughout deep cm	eroding s t least 50 shells, 50 slump moun t the expo	, a pit, ide of a g om thick v % pipi 30 d 1m long sed soil. 3, 2 x 2n 4, 5 x 2n	gully at th ander 18cm -50mm, 50% 50cm highy a x 40cm	e foot clean b cockle has sh	of the solack top 20-30mm nell frag
	into a 5 Midden 1 and slump concentra a few g.r 20m South pipi and Pit 1, 2 2, 3	x 5m terr is expose ed , 1.2m ted mostl .s. and f ., a stock cockle, t x 2m x 1m x 3m x 20 Incorpor	ace. d in the long, at y whole s .c.g.r.s. eroded s hroughout deep cm	eroding s t least 50 shells, 50 slump moun t the expo	, a pit, ide of a cm thick t % pipi 30 d 1m long sed soil. 3, 2 x 2n 4, 5 x 2n nt/Manager	gully at th ander 18cm -50mm, 50% 50cm highy a x 40cm	e foot clean b cockle has sh	of the solack top 20-30mm nell frag
4. Owner	into a 5 Midden 1 and slump concentra a few g.r 20m South pipi and Pit 1, 2 2, 3 Ohuia	x 5m terr is expose ed , 1.2m ted mostl .s. and f ., a stock cockle, t x 2m x 1m x 3m x 20 Incorpor	ace. d in the long, at y whole s .c.g.r.s. eroded s hroughout deep cm	eroding s : least 50 shells, 50 slump moun t the expo	, a pit, ide of a cm thick t % pipi 30 d 1m long sed soil. 3, 2 x 2n 4, 5 x 2n nt/Manager	gully at th ander 18cm -50mm, 50% 50cm highy a x 40cm	e foot clean b cockle has sh	of the solack top 20-30mm nell frag
4. Owner Address	into a 5 Midden 1 and slump concentra a few g.r 20m South pipi and Pit 1, 2 2, 3 Ohuia Wairo	x 5m terr is expose ed , 1.2m ted mostl .s. and f ., a stock cockle, t x 2m x 1m x 3m x 20 Incorpor a	ace. d in the long, at y whole s .c.g.r.s. eroded s hroughout deep cm	eroding s least 50 shells, 50 slump moun t the expo Tena Addr	, a pit, ide of a (cm thick t % pipi 30 d 1m long sed soil. 3, 2 x 2n 4, 5 x 2n nt/Manager	gully at th ander 18cm -50mm, 50% 50cm highy a x 40cm	e foot clean b cockle has sh	of the solack top 20-30mm nell frag
4. Owner Address	into a 5 Midden 1 and slump concentra a few g.r 20m South pipi and Pit 1, 2 2, 3 Ohuia	x 5m terr is expose ed , 1.2m ted mostl .s. and f ., a stock cockle, t x 2m x 1m x 3m x 20 Incorpor a	ace. d in the long, at y whole s .c.g.r.s. eroded s hroughout deep cm	eroding s least 50 shells, 50 slump moun t the expo Tena Addr	, a pit, ide of a (cm thick t % pipi 30 d 1m long sed soil. 3, 2 x 2n 4, 5 x 2n nt/Manager ess	gully at th ander 18cm -50mm, 50% 50cm highy a x 40cm	e foot clean b cockle has sh orly de	of the s black top 20-30mm nell frag ofined.
4. Owner Address 5. Nature o	into a 5 Midden 1 and slump concentra a few g.r 20m South pipi and Pit 1, 2 2, 3 Ohuia Wairo	x 5m terr is expose end, 1.2m ted mostl .s. and f .s. astock cockle, t x 2m x 1m x 3m x 20 Incorpor a	ace. d in the long, at y whole s .c.g.r.s. eroded s hroughout deep cm ation	eroding s least 50 shells, 50 slump moun t the expo Tena Addr	, a pit, ide of a (cm thick t % pipi 30 d 1m long sed soil. 3, 2 x 2n 4, 5 x 2n nt/Manager ess	gully at th inder 18cm -50mm, 50% 50cm highy a x 40cm a x 30cm po	e foot clean b cockle has sh orly de	of the s black top 20-30mm nell frag ofined.
 Owner Address Nature o Photogram 	into a 5 Midden 1 and slump concentra a few g.r 20m South pipi and Pit 1, 2 2, 3 Ohuia Wairo	x 5m terr is expose ed , 1.2m ted mostl .s. and f .a stock cockle, t x 2m x 1m x 3m x 20 Incorpor a h (hearsay, brid e numbers, ar	ace. d in the long, at y whole s .c.g.r.s. eroded s hroughout deep cm ation	eroding s : least 50 shells, 50 slump moun t the expo Tena Addr ed visit, etc.) y are held)	, a pit, ide of a (cm thick t % pipi 30 d 1m long sed soil. 3, 2 x 2n 4, 5 x 2n nt/Manager ess	gully at th inder 18cm -50mm, 50% 50cm highy a x 40cm a x 30cm po	e foot clean b cockle has sh orly de	of the s black top 20-30mm nell frag ofined.
 Owner Address Nature of Photogram 	into a 5 Midden 1 and slump concentra a few g.r 20m South pipi and Pit 1, 2 2, 3 Ohuia Wairo	x 5m terr is expose ed , 1.2m ted mostl .s. and f .a stock cockle, t x 2m x 1m x 3m x 20 Incorpor a h (hearsay, brid e numbers, ar	ace. d in the long, at y whole s .c.g.r.s. eroded s hroughout deep cm ation	eroding s : least 50 shells, 50 slump moun t the expo Tena Addr ed visit, etc.) y are held)	, a pit, ide of a (cm thick t % pipi 30 d 1m long sed soil. 3, 2 x 2n 4, 5 x 2n nt/Manager ess	gully at th inder 18cm -50mm, 50% 50cm highy a x 40cm a x 30cm po	e foot clean b cockle has sh orly de	of the s black top 20-30mm nell frag ofined.
 Owner Address Nature o Photogram 	into a 5 Midden 1 and slump concentra a few g.r 20m South pipi and Pit 1, 2 2, 3 Ohuia Wairo of information aphs (reference	x 5m terr is expose ed , 1.2m ted mostl .s. and f ., a stock cockle, t x 2m x 1m x 3m x 20 Incorpor a h (hearsay, bri e numbers, ar	ace. d in the long, at y whole s .c.g.r.s. eroded s hroughout deep cm ation	eroding s least 50 shells, 50 slump moun t the expo Tena Addr ed visit, etc.) y are held) ity of site)	, a pit, ide of a g cm thick t % pipi 30 d 1m long sed soil. 3, 2 x 2n 4, 5 x 2n nt/Manager ess	gully at th inder 18cm -50mm, 50% 50cm highy a x 40cm a x 30cm po	e foot clean b cockle has sh orly de	of the s black top 20-30mm nell frag ofined.
 Owner Address Nature of Photogra Aerial pl 	into a 5 Midden 1 and slump concentra a few g.r 20m South pipi and Pit 1, 2 2, 3 Ohuia Wairo of information aphs (reference hotographs (ref	x 5m terr is expose ed , 1.2m ted mostl .s. and f .a stock cockle, t x 2m x 1m x 3m x 20 Incorpor a h (hearsay, brid e numbers, ar	ace. d in the long, at y whole s c.g.r.s. eroded s hroughout deep cm ation ef or extended bers, and clar	eroding s least 50 shells, 50 slump moun t the expo Tena Addr ed visit, etc.) y are held) ity of site)	, a pit, ide of a g cm thick to % pipi 30 d 1m long sed soil. 3, 2 x 2r 4, 5 x 2r nt/Manager ress Visit,	gully at th inder 18cm -50mm, 50% 50cm highy a x 40cm a x 30cm po	e foot clean b cockle has sh orly de	of the s black top 20-30mm nell frag ofined.
 Owner Address Nature of Photogra Aerial photogra 6. Reported 	into a 5 Midden 1 and slump concentra a few g.r 20m South pipi and Pit 1, 2 2, 3 Ohuia Wàiro of information aphs (reference hotographs (re d by D C 17	x 5m terr is expose ed , 1.2m ted mostl .s. and f ., a stock cockle, t x 2m x 1m x 3m x 20 Incorpor a incorpor a chearsay, brit e numbers, ar eference numbers.	ace. d in the long, at y whole s c.g.r.s. eroded s hroughout deep cm ation ef or extended bers, and clar	eroding s least 50 shells, 50 slump moun t the expo Tena Addr ed visit, etc.) y are held) ity of site) Filek	, a pit, ide of a g cm thick to % pipi 30 d 1m long sed soil. 3, 2 x 2r 4, 5 x 2r nt/Manager ress Visit,	gully at th inder 18cm -50mm, 50% 50cm highy a x 40cm a x 30cm po	e foot clean b cockle has sh orly de	of the s black top 20-30mm nell frag ofined.
 Owner Address Nature of Photogra Aerial pl Reported Address 	into a 5 Midden 1 and slump concentra a few g.r 20m South pipi and Pit 1, 2 2, 3 Ohuia Wàiro of information aphs (reference hotographs (re dby D C 17 Wha	x 5m terr is expose eed , 1.2m ted mostl .s. and f .s. and f .a. stock cockle, t x 2m x 1m x 3m x 20 Incorpor a Incorpor a <i>c (hearsay, brid</i> <i>c numbers, ar</i> <i>eference numb</i> Nevin Wakelin S ngarei	ace. d in the long, at y whole s c.g.r.s. eroded s hroughout deep cm ation ef or extended bers, and clar	eroding s eroding s least 50 shells, 50 slump mount t the expo Tena Addr ed visit, etc.) y are held) ity of site) Filek Date	, a pit, ide of a g cm thick to % pipi 30 d 1m long sed soil. 3, 2 x 2r 4, 5 x 2r nt/Manager ress Visit,	gully at th inder 18cm -50mm, 50% 50cm highy a x 40cm a x 30cm po	e foot clean b cockle has sh orly de	of the s black top 20-30mm nell frag ofined.
 Owner Address Nature of Photogra Aerial pl Reporter Address New Zea 	into a 5 Midden 1 and slump concentra a few g.r 20m South pipi and Pit 1, 2 2, 3 Ohuia Wairo of information aphs (reference hotographs (re 17 Wha	x 5m terr is expose eed , 1.2m ted mostl .s. and f .s. and f .a. stock cockle, t x 2m x 1m x 3m x 20 Incorpor a Incorpor a <i>c (hearsay, brid</i> <i>c numbers, ar</i> <i>eference numb</i> Nevin Wakelin S ngarei	ace. d in the long, at y whole s c.g.r.s. eroded s hroughout deep cm ation ef or extended bers, and clar	eroding s least 50 shells, 50 shump moun t the expo Tena Addr ed visit, etc.) y are held) rity of site) Filek Date	, a pit, ide of a (om thick to pipi 30 d 1m long sed soil. 3, 2 x 2n 4, 5 x 2n nt/Manager ess Visit,	gully at th inder 18cm -50mm, 50% 50cm highy n x 40cm n x 30cm por paced 1:50	e foot clean b cookle has sh orly de	of the solack top 20-30mm hell frag
 4. Owner Address 5. Nature of Photogra Aerial pl 6. Reported Address 7. New Zea 	into a 5 Midden 1 and slump concentra a few g.r 20m South pipi and Pit 1, 2 2, 3 Ohuia Wairo of information aphs (reference hotographs (ref 17 What aland Historic ype of site	x 5m terr is expose eed , 1.2m ted mostl .s. and f .s. and f .a stock cockle, t x 2m x 1m x 3m x 20 Incorpor a Incorpor a <i>c (hearsay, brid</i> <i>c numbers, ar</i> <i>eference numb</i> Nevin Wakelin S ngarei	ace. d in the long, at y whole s c.g.r.s. eroded s hroughout deep cm ation ef or extended bers, and clar	eroding s least 50 shells, 50 shump moun t the expo Tena Addr ed visit, etc.) y are held) rity of site) Filek Date	, a pit, ide of a (om thick to pipi 30- d 1m long sed soil. 3, 2 x 2n 4, 5 x 2n nt/Manager ress Visit, eeper	gully at th inder 18cm -50mm, 50% 50cm highy a x 40cm a x 30cm po	e foot clean b cookle has sh orly de	of the solack top 20-30mm hell frag
 4. Owner Address 5. Nature of Photogra Aerial pl 6. Reported Address 7. New Zea 	into a 5 Midden 1 and slump concentra a few g.r 20m South pipi and Pit 1, 2 2, 3 Ohuia Wairo of information aphs (reference hotographs (re 17 Wha	x 5m terr is expose eed , 1.2m ted mostl .s. and f .s. and f .a stock cockle, t x 2m x 1m x 3m x 20 Incorpor a Incorpor a <i>c (hearsay, brid</i> <i>c numbers, ar</i> <i>eference numb</i> Nevin Wakelin S ngarei	ace. d in the long, at y whole s c.g.r.s. eroded s hroughout deep cm ation ef or extended bers, and clar	eroding s = roding s = least 50 shells, 50 slump mount t the expo Tena Addr ed visit, etc.) y are held) rity of site) Filek Date se)	, a pit, ide of a (om thick to pipi 30- d 1m long sed soil. 3, 2 x 2n 4, 5 x 2n nt/Manager ress Visit, eeper	gully at th inder 18cm -50mm, 50% 50cm highy n x 40cm n x 30cm por paced 1:50	e foot clean b cookle has sh orly de	of the solack top 20-30mm hell frag



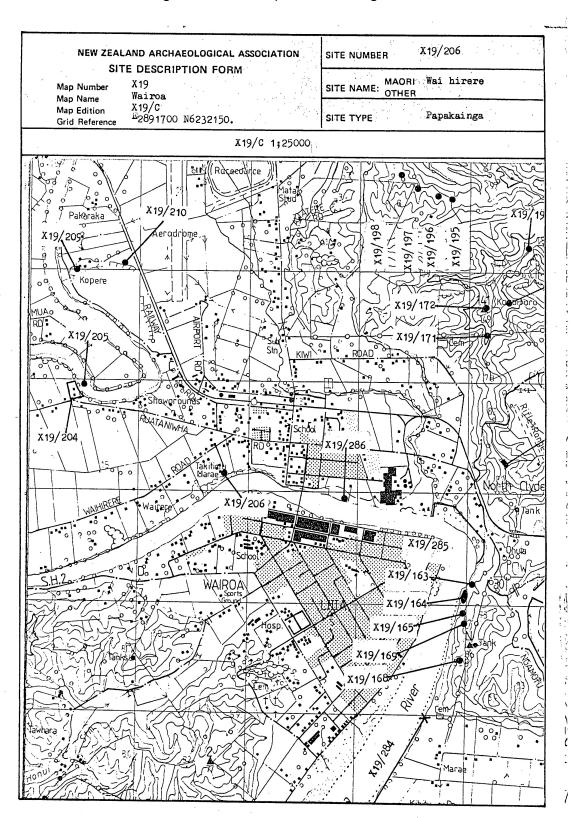



	d form (M	EIRIU)		TED 20.1.88		
Metric map number Metric map name	X19 Wairoa		SITE TYPE	MAORI OTHER	Pa	
Metric map edition	X19/C June 87					
Grid Reference	Easting 2 8	9 4 3 2	0 Norti	ning 6 2 3	2 2 6 0	<u> </u>
1. Aids to relocation of	f site <i>(attach a sketch m</i> a	ap)	1	k te statu ni Asig n		
	400m South al	ong ridge fr	om Te Uhi	lookout on SH	12.	
			. 1			
2. State of site and pos	rible future demons	N 184 4 197 11		en e		
2. State of site and pos	Pasture, prev			lin i tañ jar		
	Tabure, prev	TOURLY PIONS	neu.		•	
on thr nowthe to the along There river, The ir	, Wairoa river a ree sides, the ba arm ditch is 1m w e top of bank are , 3-4m below the is no trace of a , and it has not nterior has been	nk generally ide, the sou 3m. The Eas top of bank. ny defence a been removed ploughed abo	1m high a thern ditc tern ditch long the W according	nd im wide on h 2m wide at is mostly fi est side , ov to thenowner	top. The bottom. He: lled and for verlooking to 28.	ight ence the
pipi s Two or Most c inside Farm t three	shell, oven stone oen pits survive, of the interior i e and parallel to racks have remov other access tra	s and an iro 4 x 2mx 20c s 50cm highe the eastern ed the weste cks cross al	n hoe head m and 4 x r than a 5 and south rn ends of so.	3m x 20cm. m wide dep r es ern banks. the ditch/ba	sion runnin	
pipi s Two or Most c inside Farm t three 4. Owner Address	Mell, oven stone oen pits survive, of the interior i e and parallel to gracks have remov other access tra M Hill 'Kairangi'	s and an iro 4 x 2mx 20c s 50cm highe the eastern ed the weste cks cross al	n hoe head m and 4 x r than a 5 and south rn ends of so.	3m x 20cm. m wide dep r es ern banks.	sion runnin	
pipi s Two or Most c inside Farm t three 4. Owner Address	Shell, oven stone oen pits survive, of the interior i e and parallel to rracks have remov other access tra	s and an iro 4 x 2mx 20c s 50cm highe the eastern ed the weste cks cross al	n hoe head m and 4 x r than a 5 and south rn ends of so.	3m x 20cm. m wide dep r es ern banks. the ditch/ba Ohuia Inco	sion runnin	
pipi s Two or Most c inside Farm t three 4. Owner Address	Mell, oven stone en pits survive, of the interior i e and parallel to cracks have remov other access tra M Hill 'Kairangi' SH2	s and an iro 4 x 2mx 20c s 50cm highe the eastern ed the weste cks cross al Cks cross al Addr	n hoe head m and 4 x r than a 5 and south rn ends of so.	3m x 20cm. m wide dep⊯es ern banks. the ditch/ba the ditch/ba Ohuia Inco Wairoa	sion runnin nks and rporation	
pipi s Two or Most c inside Farm t three 4. Owner Address 5. Nature of informatic Photographs <i>(referer</i>	Mell, oven stone oen pits survive, of the interior i e and perallel to cracks have remov other access tra M Hill 'Kairangi' SH2 Wairoa	s and an iro 4 x 2mx 20c s 50cm highe the eastern ed the weste cks cross al Tena Addr ended visit, etc.) they are held)	n hoe head m and 4 x r than a 5 and south rn ends of so. nt/Manager sss	3m x 20cm. m wide dep r es ern banks. the ditch/ba Ohuia Inco	sion runnin nks and rporation	
pipi s Two or Most c inside Farm t three 4. Owner Address 5. Nature of informatic Photographs (referen Aerial photographs (6. Reported by	Mell, oven stone pen pits survive, of the interior i e and parallel to cracks have remov other access tra M Hill 'Kairangi' SH2 Wairoa mon (hearsay, brief or extent the numbers, and where preference numbers, and D C Nevin	s and an iro 4 x 2mx 20c s 50cm highe the eastern ed the weste cks cross al Tenan Addr ended visit, etc.) they are held) clarity of site) Fileka	n hoe head m and 4 x r than a 5 and south rn ends of so. nt/Manager ess Visit. 1	3m x 20cm. m wide dep⊯es ern banks. the ditch/ba the ditch/ba Ohuia Inco Wairoa	sion runnin nks and rporation	
pipi s Two or Most c inside Farm t three 4. Owner Address 5. Nature of informatic Photographs (referen Aerial photographs (6. Reported by Address	Mell, oven stone on pits survive, of the interior i e and parallel to cracks have remov other access tra M Hill 'Kairangi' SH2 Wairoa mon (hearsay, brief or extent the numbers, and where 'reference numbers, and	s and an iro 4 x 2mx 20c s 50cm highe the eastern ed the wester cks cross al Tenaa Addr ended visit, etc.) they are held) clarity of site)	n hoe head m and 4 x r than a 5 and south rn ends of so. nt/Manager ess Visit. 1	3m x 20cm. m wide dep⊯es ern banks. the ditch/ba the ditch/ba Ohuia Inco Wairoa	sion runnin nks and rporation	
pipi s Two or Most c inside Farm t three 4. Owner Address 5. Nature of informatic Photographs (referen Aerial photographs (6. Reported by Address	shell, oven stone pen pits survive, of the interior i e and perallel to Gracks have remov other access tra M Hill 'Kairangi' SH2 Wairoa on (hearsay, brief or extent the numbers, and where (reference numbers, and D C Nevin 17 Wakelin St	s and an iro 4 x 2mx 20c s 50cm highe the eastern ed the weste cks cross al Tenar Addr Ended visit, etc.) they are held) clarity of site) Filekk Date	n hoe head m and 4 x r than a 5 and south rn ends of so. nt/Manager sss Visit. 1	3m x 20cm. m wide dep⊯es ern banks. the ditch/ba the ditch/ba Ohuia Inco Wairoa	esion runnin nks and rporation an.	
pipi s Two or Most c inside Farm t three 4. Owner Address 5. Nature of informatic Photographs (referen Aerial photographs (6. Reported by Address	shell, oven stone pen pits survive, of the interior i e and parallel to gracks have remov other access tra M Hill 'Kairangi' SH2 Wairoa pon (hearsay, brief or extended for enumbers, and where for ference numbers, and D C Nevin 17 Wakelin St Whangarei	s and an iro 4 x 2mx 20c s 50cm highe the eastern ed the weste cks cross al Tena Addr ended visit, etc.) they are held) clarity of site) Fileke Date e use)	n hoe head m and 4 x r than a 5 and south rn ends of so. nt/Manager ess Visit. 1	3m x 20cm. m wide deppes ern banks. the ditch/ba Ohuia Inco Wairoa	sion runnin nks and rporation an.	





Grid Reference Easting 2, 8 9 1, 7 0, 0, Northing 6, 2 3 2 1, 5, 0, 1. Aids to relocation of site (attach a sketch map) Takitimu Marae, off Waihirere Ed. 2. State of site and possible future damage Marae grounds. 3. Description of site (Supply full details, history, local environment, references, sketches, etc. If extra sheets are stack include a summary here) Takitimu marae is on the North side of the Wairoa river, and about 15m above it. There have been at least three wharepuni here. The stream to the West is where the Takitimu cance was beacher 150m East in a drain on Bruce Henleys, a midden of whole oockle shell was exposed in the sides of a drain, about 100m from the river. The shell was everal metres long and under 300m of silt topsoil. The drain now full of weed. Several broken adze have been found here in course of market gardening, on 2hs. 4. Owner Address Takitimu Marae Address 4. Owner Address Takitimu Marae Address 5. Nature of information (hearsey, brief or extended visit, etc.) Visit, Reay Paku, Bruce Henley. Photographs (reference numbers, and where they are held) — Aerial photographs (reference numbers, and where they are held) — Address D C Nevin Advert they are held — 7. New Zealand Historic Places Trust (for office use) — Present condition and future danger of destruction larger barder	Metric map number Metric map name Metric map edition	D FORM (METRIC) X19 Wairoa X19/C June 87 Final	DATE VISITED 26.1.88 SITE TYPE ?? Papakainga SITE NAME: MAORI Takitimu OTHER or Wai-hirere
4. Owner Takitimu Marae Tenant/Manager Address Takitimu Marae Tenant/Manager 4. Owner Address Takitimu Marae 5. Nature of information (<i>hearsay, brief or extended visit, etc.</i>) Visit, Reay Paku, Bruce Henley. 7. New Zesland Historic Places Trust (for office use) D C Nevin 7. New Zesland Historic Places Trust (for office use) Tige of site	Grid Reference	Easting 2, 8 9 1 7 0	0 Northing 6 2 3 2 1 5 0
2. State of site and possible future damage Marae grounds. 3. Description of site (Supply full details, history, local environment, references, sketches, etc. If extra sheets are attack include a summary here) Takitimu marae is on the North side of the Wairoa river , and about 15m above it. There have been at least three wharepuni here. The stream to the West is where the Takitimu cance was beacher 150m East in a drain on Bruce Henleys, a midden of whole cockle shell was exposed in the sides of a drain, about 100m from the river. The shell was several metree long and under 30cm of silt toppoil. The drain now full of weed. Several broken addse have been found here in course of market gardening, on 2ha. 4. Owner Takitimu Marae Tenant/Manager Address 5. Nature of information (hearsay, brief or extended visit, etc.) Visit, Reay Paku, Bruce Henley. Photographs (reference numbers, and where they are held) — Aerial photographs (reference numbers, and clarity of site) — 6. Reported by D C Nevin Filekeeper Date Address 17 Wakelin St Date Type of site — Present condition and future danger of destruction	1. Aids to relocation of	site (attach a sketch map)	
Aurae grounds. 3. Description of site (Supply full details, history, local environment, references, sketches, etc. If extra sheets are attact include a summary here) Takitimu marae is on the North side of the Wairoa river , and about 15m above it. There have been at least three wharepuni hore. The stream to the West is where the Takitimu cance was beacher 150m East in a drain on Bruce Henleys, a midden of whole cockle shell was sposed in the sides of a drain, about 100m from the river. The shell was several metres long and under 30cm of silt topsoil. The drain now full of weed. Several broken adze have been found here in course of market gardening, on 2ha. 4. Owner Address Takitimu Marae Tenant/Manager Address 5. Nature of information (hearsey, brief or extended visit, etc.) Visit, Reay Paku, Bruce Henley. Photographs (reference numbers, and where they are held) — Aerial photographs (reference numbers, and clarity of site) — 6. Reported by Address D C Nevin Ti Wakelin St Whangarei Filekeeper Date 7. New Zealand Historic Places Trust (for office use) Present condition and future danger of destruction		Takitimu Marae, off Waih	rere Ed.
Aurae grounds. 3. Description of site (Supply full details, history, local environment, references, sketches, etc. If extra sheets are attact include a summary here) Takitimu marae is on the North side of the Wairoa river , and about 15m above it. There have been at least three wharepuni hore. The stream to the West is where the Takitimu cance was beacher 150m East in a drain on Bruce Henleys, a midden of whole cockle shell was sposed in the sides of a drain, about 100m from the river. The shell was several metres long and under 30cm of silt topsoil. The drain now full of weed. Several broken adze have been found here in course of market gardening, on 2ha. 4. Owner Address Takitimu Marae Tenant/Manager Address 5. Nature of information (hearsey, brief or extended visit, etc.) Visit, Reay Paku, Bruce Henley. Photographs (reference numbers, and where they are held) — Aerial photographs (reference numbers, and clarity of site) — 6. Reported by Address D C Nevin Ti Wakelin St Whangarei Filekeeper Date 7. New Zealand Historic Places Trust (for office use) Present condition and future danger of destruction			
 3. Description of site (Supply full details, history, local environment, references, sketches, etc. If extra sheets are attack include a summary here) Takitimu marae is on the North side of the Wairoa river , and about 15m above it. There have been at least three wharepund here. The stream to the West is where the Takitimu cance was beacher 150m East in a drain on Bruce Henleys, a midden of whole cockle shell was exposed in the sides of a drain, about 10m from the river. The shell was several metres long and under 30cm of silt topsoil. The drain now full of weed. Several broken adze have been found here in course of market gardening, on 2ha. 4. Owner Address Takitimu Marae Tenant/Manager Address 5. Nature of information (hearsay, brief or extended visit, etc.) Visit, Reay Paku, Bruce Henley. Photographs (reference numbers, and where they are held) — Aerial photographs (reference numbers, and clarity of site)	2. State of site and pos	sible future damage	
include a summary here) Takitimu marae is on the North side of the Wairoa river , and about 15m above it. There have been at least three wharepuni here. The stream to the West is where the Takitimu cance was beacher 150m East in a drain on Bruce Henleys, a midden of whole cockle shell was exposed in the sides of a drain, about 100m from the river. The shell was several metres long and under 30cm of silt topsoil. The drain now full of weed. Several broken adse have been found here in course of market gardening, on 2ha. 4. Owner Address Takitimu Marae Tenant/Manager Address 5. Nature of information (hearsay, brief or extended visit, etc.) Visit, Reay Paku, Bruce Henley. Photographs (reference numbers, and where they are held) Aerial photographs (reference numbers, and where they are held) Aerial photographs (reference numbers, and clarity of site) 6. Reported by Address D C Nevin Ti Wakelin St Whangarei 7. New Zealand Historic Places Trust (for offlice use) Present condition and future danger of destruction		Marae grounds.	
 about 15m above it. There have been at least three wharepunihere. The stream to the West is where the Takitimu cance was beacher. 150m East in a drain on Bruce Henleys, a midden of whole cockle shell was exposed in the sides of a drain, about 100m from the river. The shell was several metres long and under 30cm of silt topsoil. The drain now full of weed. Several broken adze have been found here in course of market gardening, on 2ha. 4. Owner Address Takitimu Marae Tenant/Manager Address 5. Nature of information (hearsay, brief or extended visit, etc.) Photographs (reference numbers, and where they are held) Aerial photographs (reference numbers, and clarity of site) 6. Reported by Address D C Nevin T7 Wakelin St Whangarei 7. New Zealand Historic Places Trust (for office use) At the file of site Type of site Takitimu St Takitimu Type of site Takitimu Type			nent, references, sketches, etc. If extra sheets are attach
 cockle shell was exposed in the sides of a drain, about 100m from the river. The shell was several metres long and under 30cm of silt topsoil. The drain now full of weed. Several broken adze have been found here in course of market gardening, on 2ha. Owner Address Takitimu Marae Tenant/Manager Address Nature of information (hearsay, brief or extended visit, etc.) Visit, Reay Paku, Bruce Henley. Photographs (reference numbers, and where they are held) Aerial photographs (reference numbers, and clarity of site) Reported by D C Nevin Filekeeper 17 Wakelin St Whangarei New Zealand Historic Places Trust (for office use) Aerial photograph site Present condition and future danger of destruction 		about 15m above it. Ther here.	e have been at least three wharepuni
Address Address 5. Nature of information (hearsay, brief or extended visit, etc.) Visit, Reay Paku, Bruce Henley. Photographs (reference numbers, and where they are held) Aerial photographs (reference numbers, and clarity of site) 6. Reported by D C Nevin Address 17 Wakelin St Date Whangarei 7. New Zealand Historic Places Trust (for offlice use) AHH Type of site	. *	cockle shell was exposed from the river. The shel 30cm of silt topsoil. Th	in the sides of a drain, about 100m l was several metres long and under
Address Address 5. Nature of information (hearsay, brief or extended visit, etc.) Visit, Reay Paku, Bruce Henley. Photographs (reference numbers, and where they are held) Aerial photographs (reference numbers, and clarity of site) 6. Reported by D C Nevin Address 17 Wakelin St Date Whangarei 7. New Zealand Historic Places Trust (for offlice use) AHH Type of site		-	
Address Address 5. Nature of information (hearsay, brief or extended visit, etc.) Visit, Reay Paku, Bruce Henley. Photographs (reference numbers, and where they are held) Aerial photographs (reference numbers, and clarity of site) 6. Reported by D C Nevin Address 17 Wakelin St Date Whangarei 7. New Zealand Historic Places Trust (for offlice use) AHH Type of site		-	
Address Address 5. Nature of information (hearsay, brief or extended visit, etc.) Visit, Reay Paku, Bruce Henley. Photographs (reference numbers, and where they are held) Aerial photographs (reference numbers, and clarity of site) 6. Reported by D C Nevin Address 17 Wakelin St Date Whangarei 7. New Zealand Historic Places Trust (for offlice use) AHH Type of site		-	
Address Address 5. Nature of information (hearsay, brief or extended visit, etc.) Visit, Reay Paku, Bruce Henley. Photographs (reference numbers, and where they are held) Aerial photographs (reference numbers, and clarity of site) 6. Reported by D C Nevin Address 17 Wakelin St Date Whangarei 7. New Zealand Historic Places Trust (for offlice use) AHH Type of site		-	
Photographs (reference numbers, and where they are held) Aerial photographs (reference numbers, and clarity of site) 6. Reported by Address D C Nevin Filekeeper Address 17 Wakelin St Date Whangarei 7. New Zealand Historic Places Trust (for office use) Address Type of site Present condition and future danger of destruction		-	
Photographs (reference numbers, and where they are held) Aerial photographs (reference numbers, and clarity of site) 6. Reported by Address D C Nevin Filekeeper Address 17 Wakelin St Date Whangarei 7. New Zealand Historic Places Trust (for office use) Address Type of site Present condition and future danger of destruction		gardening, on 2ha. Takitimu Marae Ten	been found here in course of market ant/Manager
Photographs (reference numbers, and where they are held) Aerial photographs (reference numbers, and clarity of site) 6. Reported by Address D C Nevin Filekeeper Address 17 Wakelin St Date Whangarei 7. New Zealand Historic Places Trust (for office use) Address Type of site Present condition and future danger of destruction		gardening, on 2ha. Takitimu Marae Ten	been found here in course of market ant/Manager
Aerial photographs (reference numbers, and clarity of site) 6. Reported by Address D C Nevin 17 Wakelin St Whangarei 7. New Zealand Historic Places Trust (for office use) AHH Type of site	Address	gardening, on 2ha. Takitimu Marae Ten Add	been found here in course of market ant/Manager ress
6. Reported by Address D C Nevin 17 Wakelin St Whangarei Filekeeper Date 7. New Zealand Historic Places Trust (for office use) AH Type of site	Address 5. Nature of informatio	gardening, on 2ha. Takitimu Marae Ten Add	been found here in course of market ant/Manager ress
Address 17 Wakelin St Date Whangarei 7. New Zealand Historic Places Trust (for office use) Type of site Present condition and future danger of destruction	Address 5. Nature of informatio Photographs <i>(referen</i>	gardening, on 2ha. Takitimu Marae Ten Add n (hearsay, brief or extended visit, etc.) ce numbers, and where they are held)	been found here in course of market ant/Manager ress
7. New Zealand Historic Places Trust <i>(for office use)</i>	Address 5. Nature of informatio Photographs <i>(referen</i>	gardening, on 2ha. Takitimu Marae Ten Add n (hearsay, brief or extended visit, etc.) ce numbers, and where they are held)	been found here in course of market ant/Manager ress
A H Type of site Present condition and future danger of destruction	Address 5. Nature of informatio Photographs <i>(referen</i> Aerial photographs <i>(r</i> 6. Reported by	gardening, on 2ha. Takitimu Marae Ten Add n (hearsay, brief or extended visit, etc.) ce numbers, and where they are held) reference numbers, and clarity of site) D C Nevin File	been found here in course of market ant/Manager ress Visit, Reay Paku, Bruce Henley.
	Address 5. Nature of informatio Photographs <i>(referen</i> Aerial photographs <i>(r</i> 6. Reported by	gardening, on 2ha. Takitimu Marae Ten Add n (hearsay, brief or extended visit, etc.) ce numbers, and where they are held) reference numbers, and clarity of site) D C Nevin File 17 Wakelin St Date	been found here in course of market ant/Manager ress Visit, Reay Paku, Bruce Henley.
	Address 5. Nature of informatio Photographs <i>(referen</i> Aerial photographs <i>(r</i> 6. Reported by Address	gardening, on 2ha. Takitimu Marae Ten Add n (hearsay, brief or extended visit, etc.) ce numbers, and where they are held) reference numbers, and clarity of site) D C Nevin File 17 Wakelin St Data Whangarei	been found here in course of market ant/Manager ress Visit, Reay Paku, Bruce Henley.
- Local environment today	Address 5. Nature of informatio Photographs (referen Aerial photographs (r 6. Reported by Address 7. New Zealand Historic	gardening, on 2ha. Takitimu Marae Ten Add n (hearsay, brief or extended visit, etc.) ce numbers, and where they are held) reference numbers, and clarity of site) D C Nevin File 17 Wakelin St Date Whangarei c Places Trust (for office use)	been found here in course of market ant/Manager ress Visit, Reay Paku, Bruce Henley.





Metric map number Metric map name Metric map edition	RD FORM (METRIC) X19 Wairoa X19/C June 87 Final	SITE TYPE Pa, papakaing SITE NAME: MAORI Te Uhi OTHER
Grid Reference	Easting 2 8 9 4 0 0	0 Northing 6 2 3 1 7 0 0
1. Aids to relocation	of site (attach a sketch map)	
	Along the river bank East o	f Ngamotu Rd., East of Te Uhi Rd.
. *		
2. State of site and po	ossible future damage	
	Cemetery reserves, marae, h	ouses, gardens.
3. Description of site include a summary		nent, references, sketches, etc. If extra sheets are attach
	Awatere Stream and stretche There are three low mounds probably were pa. Lambert, T. 'Te-Uhi-a-Karor at the mouth of the Awater are still standing , but th into the Wairoa River. A pa of Kiore and Karoro, t	which are now cemeteries, and which co, a very large palisaded pd situated co creek The palisades in some case the front of the pa has long since fall woo sons of Rakai-Te-Awe.
	residesa chapel at this within the distance of two prayers we had 4 to 500 per James Hamlin arrived 26 Dec Lambert,Tin 186580	ember 1844 to establish the mission h or 100 natives at the Kurupakiaka pa,
	better known as Hamana's pa township.	, at Te Uhi, nearly opposite the infa
·		
4. Owner Address	Maori Land Tena Add	ant/Manager ress
	· ·	
	· · · · · · · · · · · · · · · · · · ·	Lenhard (HIM) (L. 2001)
	ion (hearsay, brief or extended visit, etc.) ence numbers, and where they are held)	Lambert, E'The Story of Old Wairoa' Williams, 'The Turanga Journals'
	(reference numbers, and clarity of site)	Several photos from 1880's published
6. Reported by Address	D C Nevin File 17 Wake⊥in St Date Whangarei	ceeper
7. New Zealand Histo	pric Places Trust (for office use)	
A D Type of site Local enviro		resent condition and future danger of destruction

Map Number X19 Map Nume Wairoa Map Gird Reterance 22694000 N6231700. Iambert, T. 1925 and 1977, The Story of old Wairoa. p 208. To Uh Pa, in the Seventies MAORI Te Uhi SITE NAME: OTHER SITE NAME: OTHER		LAND ARCHAEOLOGICAL ASSOCIATION TE DESCRIPTION FORM	SITE NUMBER X19/285		
Map Edition Grid Reference X19/C E2894000 N6231700. Iambert, T. 1925 and 1977, The Story of old Wairca. p 208. Page 200 Page	Map Number	X19	SITE NAME: OT	NORI Te Uhi HER	
Lambert, T. 1925 and 1977, The Story of old Wairoa. p 208.	Map Edition	X19/C			a
p 208.					
p 208.			· · ·		
p 208.		Lowbert T 1925 and 1977 The	Story of old We	ime	
Te Uh Pa, in the Seventies				110a.	
			n an		
To Uhi Pa, in the Seventies					
To Uhi PA, in the Seventies					
Te Uhi Pa, in the Seventies					
Te Uh Pa, in the Seventies					
Te Uh Pa, in the Seventies			\sim		
Te Uhi Pa, in the Seventies		·	1		
Te Uh Pa, in the Seventies			RILLI		
Te Uhr Pa, in the Seventies					
To Uhi Pa, in the Seventies					
Te Uhi Pa, in the Seventies	· · ·	. ×			
			Te Uhi Pa, iu	the Seventies	
			· • • • • •	 	
		£			

